JOHN WAYNE AIRPORT

GENERAL AVIATION INPROVEMENT PROGRAM SOUTHWEST LIMITED SERVICE FBO SITE

American Aircraft Maintenance



PROJECT DATA

JOB ADDRESS 2980 AIRWAY AVE. COSTA MESA, CA PROJECT DIRECTORY

91364

AMERICAN AIRCRAFT MAINTENANCE 19711-B CAMPUS DRIVE CITY: Santa ana STATE:

CITY: STATE:

92707

CSA ARCHITECTS 21021 VENTURA BLVD., SUITE 330 WOODLAND HILLS

CONTACT: LINA TULLBERG E-MAIL: lina@aviation4s.com PHONE: 949-852-8420 FAX: 949-852-8709

CONTACT: DANIEL H. CLINGER E-MAIL: daniel.clinger@csaarc.com PHONE: 310-824-8711 FAX: 310-824-8715

CIVIL ENGINEER: STANTEC 38 TECHNOLOGY DR. CITY: **IRVINE** STATE: ZIP:

92618

ARCHITECT: ADDRESS: 2669 SATURN ST. CITY: STATE: ZIP: CA 92821

E-MAIL: jeff.wilkerson@stantec.com PHONE: 949.923.6959 FAX: 949.923.1449

CONTACT: JEFF WILKERSON

CONTACT: SAM KIM E-MAIL: samuel@sglainc.com PHONE: 562.905.0800 FAX: 562.905.0880

SHEET INDEX ARCHITECTURAL

70

COVER SHEET BIRDS EYE VIEW FROM EAST BIRDS EYE VIEW FROM WEST OFFICES VIEW FROM STREET VIEW FROM AIRSIDE FBO VIEW FROM LANDSIDE

A1.3 PHASING PLAN A1.4 ENLARGED SITE PLAN A1.5 ENLARGED SITE PLAN A1.6 TRANSITION SURFACE

A1.1 SITE PLAN OVERALL

DEVELOPMENT ZONES

A2.1 HANGAR 1 / OFFICES PLANS A2.2 HANGAR 2 / FBO PLANS

A3.1 HANGAR 1/OFFICES ELEVATIONS & SECTIONS CIVIL A3.2 HANGAR 2/ FBO ELEVATIONS & SECTIONS

A4.1 OUTLINE SPECIFICATIONS

C1.0 CIVIL SITE PLAN C1.2 CIVIL SITE PLAN DRAINAGE & GRADING PLAN DRAINAGE & GRADING PLAN **UTILITIES PLAN**

GENERAL REQUIREMENTS & DETAILS

LANDSCAPE

LP-1 LANDSCAPE PLAN LP-2 ENLARGED LANDSCAPE PLAN LP-3 ENLARGED LANDSCAPE PLAN LP-4 PLANT MATERIALS







GENERAL AVIATION IMPROVEMENT PROGRAM COUNTY OF ORANGE, CALIFORNIA

BIRDS EYE VIEW FROM EAST







GENERAL AVIATION IMPROVEMENT PROGRAM COUNTY OF ORANGE, CALIFORNIA

BIRDS EYE VIEW FROM WEST

A0.2







GENERAL AVIATION IMPROVEMENT PROGRAM COUNTY OF ORANGE, CALIFORNIA

OFFICES VIEW FROM STREET

A0.3







GENERAL AVIATION IMPROVEMENT PROGRAM COUNTY OF ORANGE, CALIFORNIA

VIEW FROM AIRSIDE







GENERAL AVIATION IMPROVEMENT PROGRAM COUNTY OF ORANGE, CALIFORNIA

FBO VIEW FROM LANDSIDE









GENERAL AVIATION IMPROVEMENT PROGRAM COUNTY OF ORANGE, CALIFORNIA

INTERIOR VIEWS

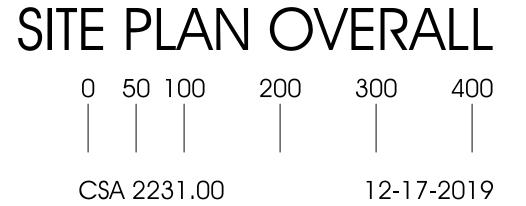
A0.6

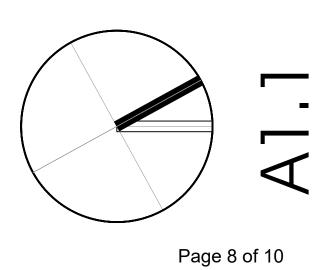


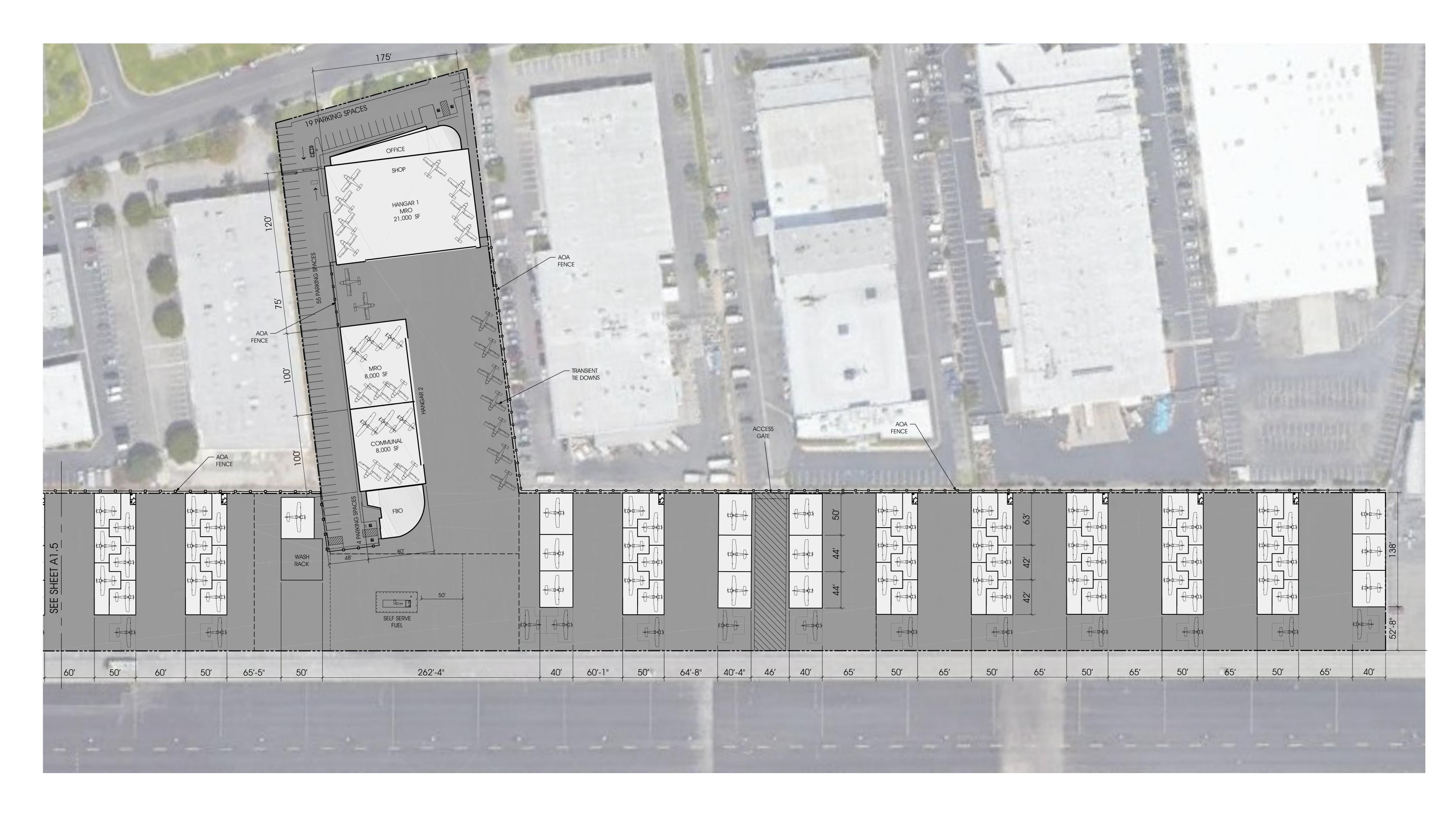




GENERAL AVIATION IMPROVEMENT PROGRAM COUNTY OF ORANGE, CALIFORNIA



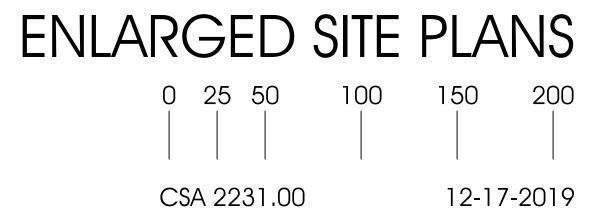


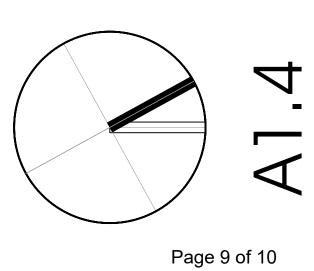


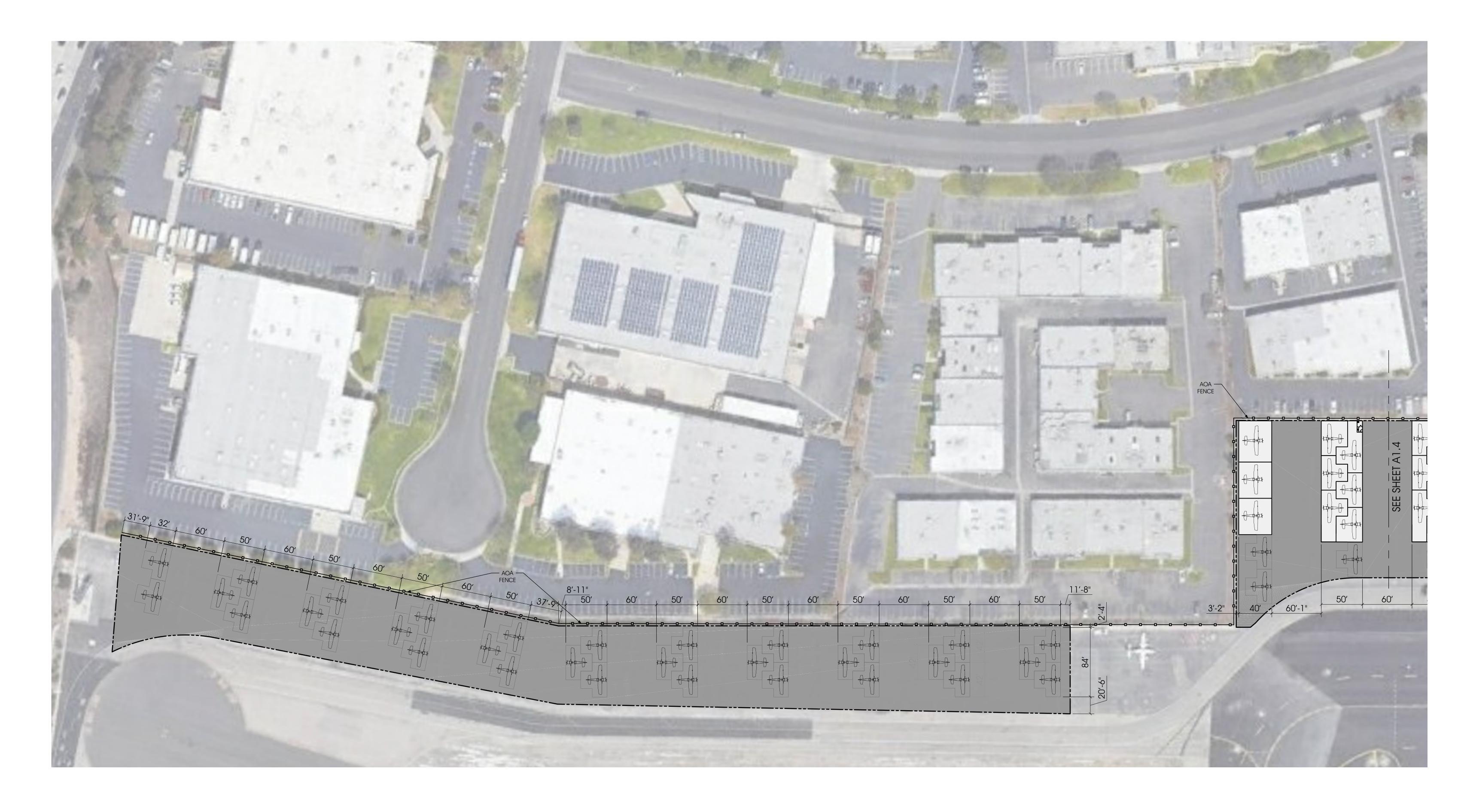




GENERAL AVIATION IMPROVEMENT PROGRAM COUNTY OF ORANGE, CALIFORNIA



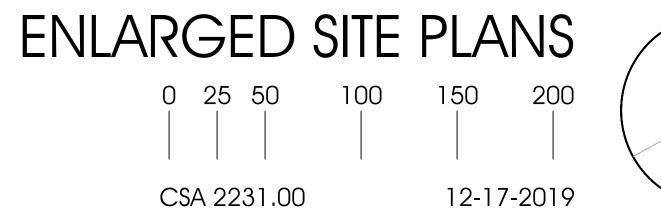








GENERAL AVIATION IMPROVEMENT PROGRAM COUNTY OF ORANGE, CALIFORNIA



Page 10 of 10